# **GENTERPOINTE SHOP** FOR LEASE | LAKE OSWEGO, OREGON





#### LOCATION

I-5 & Kruse Way, Lake Oswego, Oregon

#### AVAILABLE SPACE

1,020 SF | 3,420 SF

#### RENTAL RATE

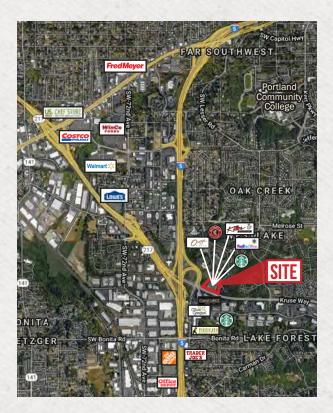
Please call for details

#### HIGHLIGHTS

- Prominent retail center located at I-5 and Hwy 217, at the gateway to Lake Oswego/Kruse Way.
- Surrounded by SW Portland's highest income households and densest concentration of suburban office space, providing easy access to full-day customers and activity.

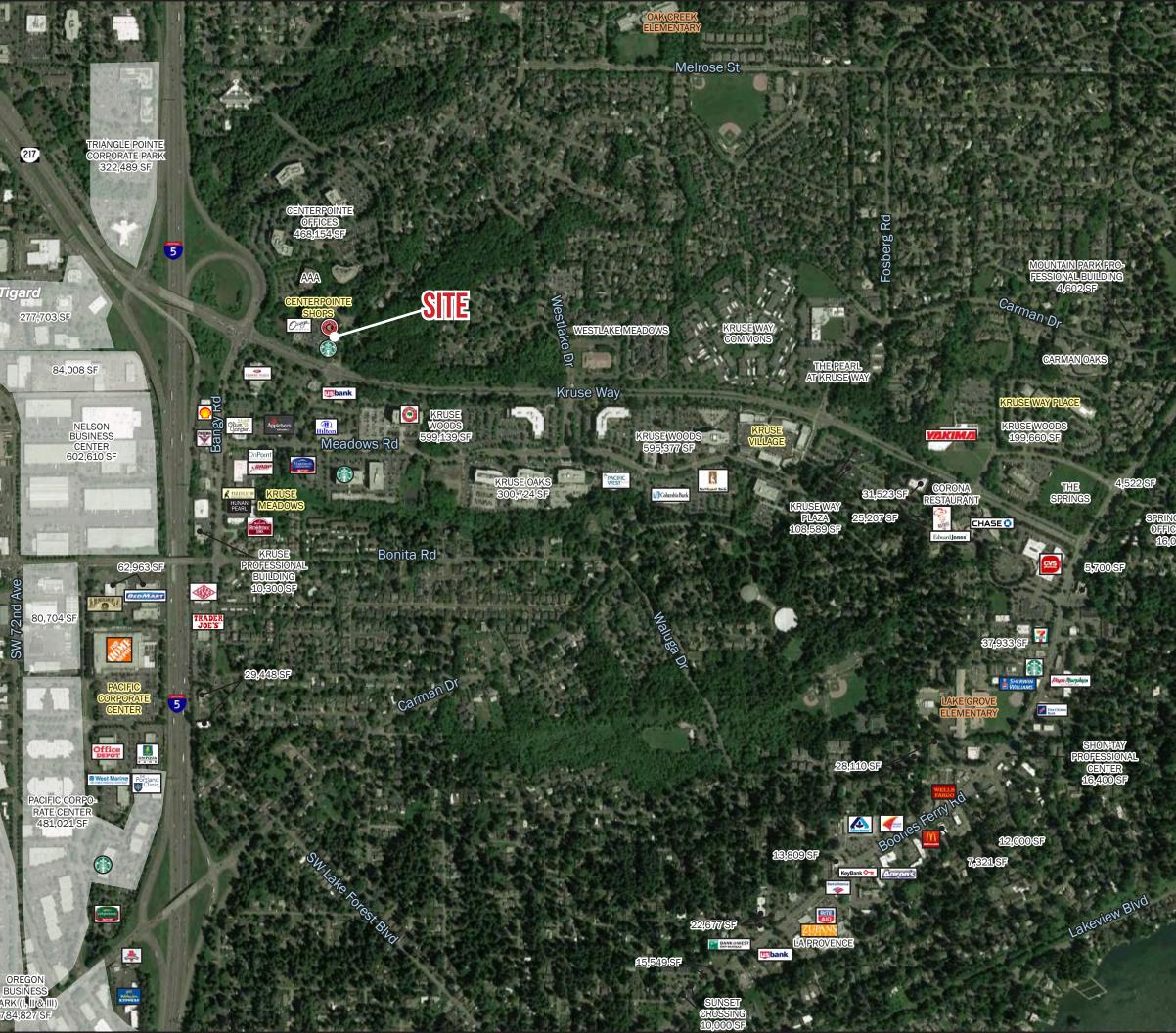
#### TRAFFIC COUNTS

I-5 - 160,729 ADT ('22) Hwy 217 - 105,228 ADT ('22) Kruse Way - 25,714 ADT ('22)





Jeff Olson 503.957.1452 | jeff@cra-nw.com Kelli Maks 503.680.3765 | kelli@cra-nw.com 503.274.0211 www.cra-nw.com



### CENTERPOINTESHOPS I-5 & KRUSE WAY LAKE OSWEGO<sup>COLO</sup>RITUDO

LAKEOSWEGO JUNIORSCHOOL

LAKEOSWEGO TENNIS CENTER



6,500SF

Boreek Epark 00sf

Lake Oswego

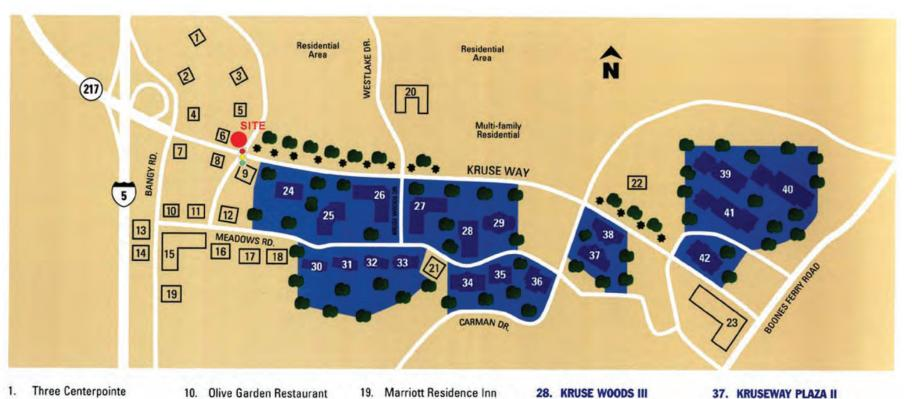
LAKE OSWEGO HUNT OLUB

LAKE OSWEGO



#### AREA SITE PLAN





- Three Centerpointe 1.
- 2. **Five Centerpointe** 
  - **Two Centerpointe**
- AAA Building 4.

3.

6.

7.

8.

- One Centerpointe 5.
  - Oswego Grill Lake Oswego
  - Crowne Plaza Hotel Stanford's Restaurant
- 9. U.S. Bank

- 10. Olive Garden Restaurant 11. Applebee's Restaurant 12. Hilton Garden Inn
- 13. Phoenix Inn
- 14. Former Chevy's
- 15. Kruse Meadows Shopping
- 16. Fairfield Inn
- 17. 6000 Meadows
- 18. 5800 Meadows

- 20. Westlake Village
  - 21. Oregon Bar Building
  - 22. Safeco Insurance Building
  - 23. Mercantile Village
  - 24. KRUSE WOODS V
  - 25. KRUSE WOODS IV
  - 26. KRUSE WOODS II
  - 27. KRUSE WOODS I



### **CENTERPOINTE SHOPS** I-5 & KRUSE WAY

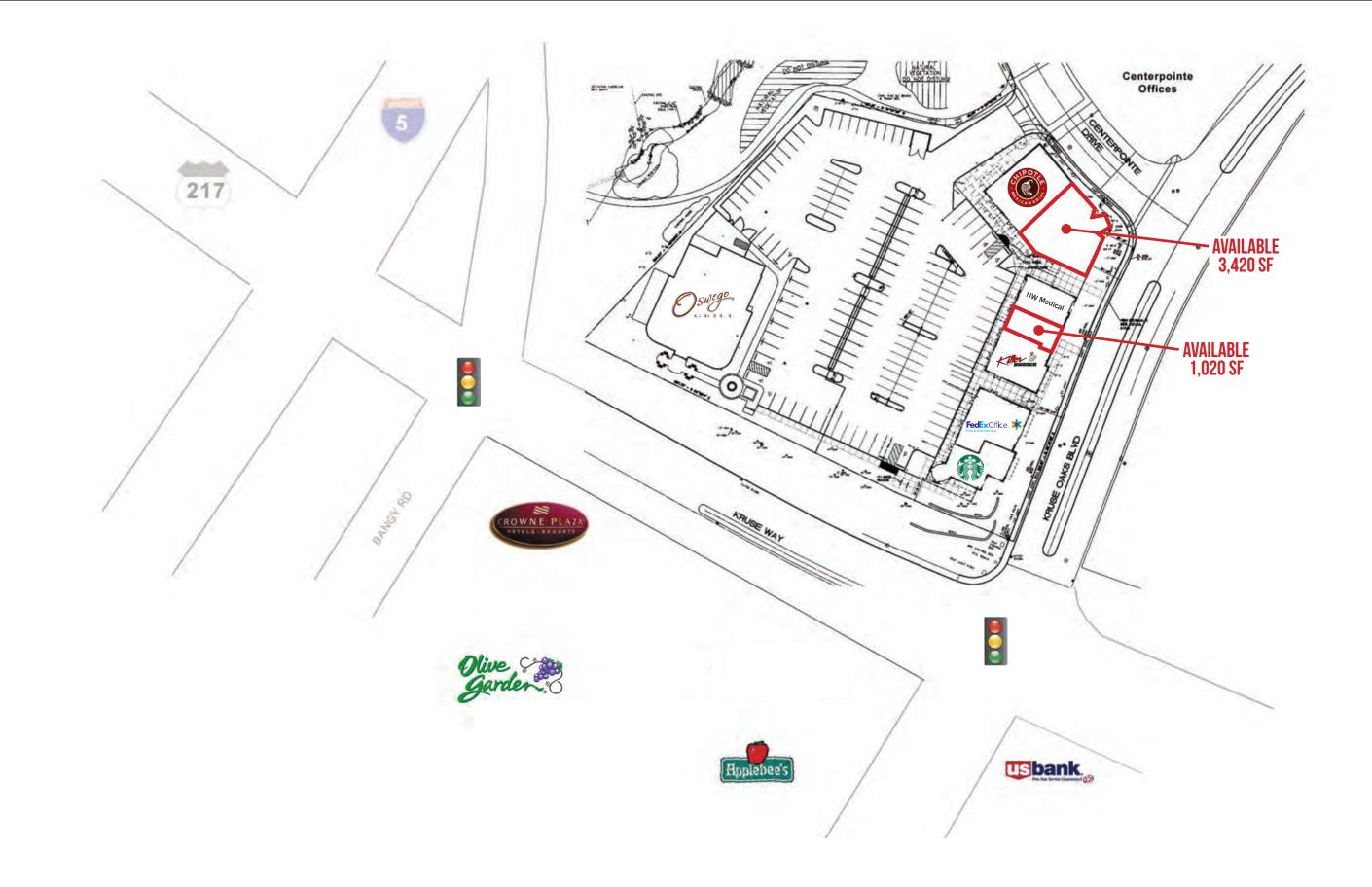
LAKE OSWEGO, OR

- 28. KRUSE WOODS III
- 29. 4949 MEADOWS
- 30. KRUSE OAKS IV (future)
- 31. KRUSE OAKS III (future)
- 32. KRUSE OAKS II (future)
- 33. KRUSE OAKS I
- 34. 5000 MEADOWS
- 35. 4900 MEADOWS
- 36. 4800 MEADOWS

- 37. KRUSEWAY PLAZA II
- 38. KRUSEWAY PLAZA I
- 39. 4000 KRUSE WAY PLACE - Building C
- 40. 4000 KRUSE WAY PLACE - Building B
- 41. 4000 KRUSE WAY PLACE - Building A
- 42. 4004 KRUSE WAY



SITE PLAN

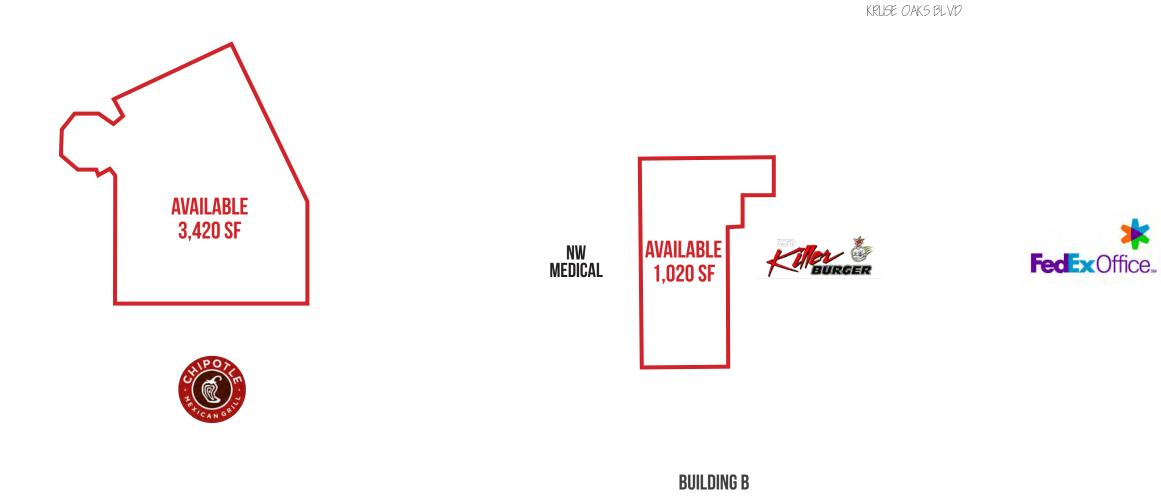


## **CENTERPOINTE SHOPS** I-5 & KRUSE WAY

LAKE OSWEGO, OR



CENTERPOINTE DRIVE



**BUILDING C** 

## **CENTERPOINTE SHOPS** I-5 & KRUSE WAY

LAKE OSWEGO, OR



**KRUSE WAY** 

**BUILDING A** 



### **CENTERPOINTE SHOPS** I-5 & KRUSE WAY

LAKE OSWEGO, OR

Source: Regis – SitesUSA (2022)	1 MILE	3 MILE	5 MILE
Estimated Population 2022	10,295	105,098	269,176
Projected Population 2027	10,406	107,045	273,960
Average HH Income	\$143,170	\$130,952	\$129,346
Median Home Value	\$582,790	\$520,711	\$520,393

25,888

85.3%

112,374

82.6%

227,012

82.6%

DEMOGRAPHIC SUMMARY

Daytime Demographics 16+

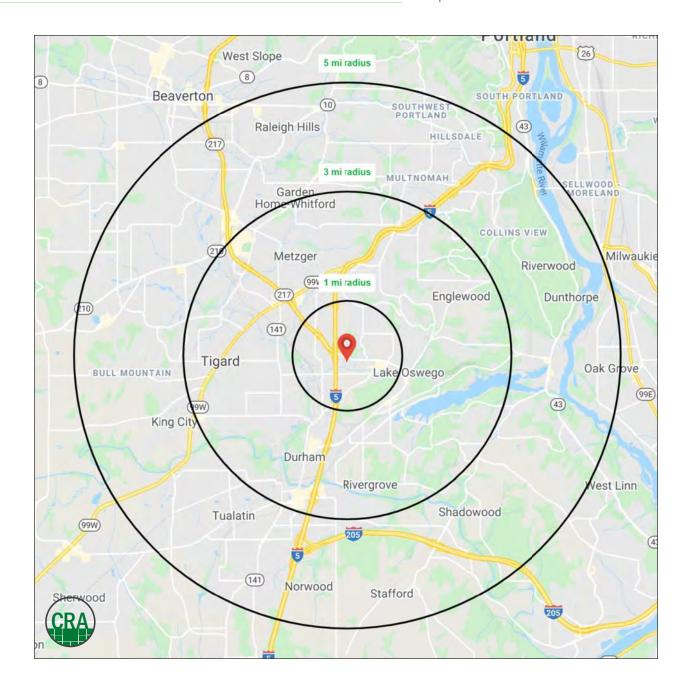
Some College or Higher

# \$143,170 Average Household Income

1 MILE RADIUS

L**12,37**4 1

Daytime Demographics Age 16 Years or Over **3 MILE RADIUS** 



#### **Summary Profile**

2010-2020 Census, 2022 Estimates with 2027 Projections Calculated using Weighted Block Centroid from Block Groups



Lat/Lon: 45.42/-122.7393

10 Centerpointe Dr	1 mi	3 mi	5 mi
Lake Oswego, OR 97035	radius	radius	radius
Population	-	-	
2022 Estimated Population	10,295	105,098	269,176
2027 Projected Population	10,406	107,045	273,960
2020 Census Population	10,456	105,174	269,870
2010 Census Population	9,503	97,496	250,361
Projected Annual Growth 2022 to 2027	0.2%	0.4%	0.4%
Historical Annual Growth 2010 to 2022	0.7%	0.6%	0.6%
2022 Median Age	40.2	41.3	41.2
Households			
2022 Estimated Households	4,192	43,523	111,939
2027 Projected Households	4,422	45,555	117,010
2020 Census Households	4,262	43,549	112,152
2010 Census Households	3,971	40,763	104,938
Projected Annual Growth 2022 to 2027	1.1%	0.9%	0.9%
Historical Annual Growth 2010 to 2022	0.5%	0.6%	0.6%
Race and Ethnicity			
2022 Estimated White	72.9%	74.6%	74.5%
2022 Estimated Black or African American	1.3%	1.9%	1.9%
2022 Estimated Asian or Pacific Islander	12.5%	7.2%	7.5%
2022 Estimated American Indian or Native Alaskan	0.4%	0.7%	0.7%
2022 Estimated Other Races	12.9%	15.6%	15.4%
2022 Estimated Hispanic	8.4%	11.9%	11.7%
Income			
2022 Estimated Average Household Income	\$143,170	\$130,952	\$129,346
2022 Estimated Median Household Income	\$104,303	\$99,382	\$98,855
2022 Estimated Per Capita Income	\$58,371	\$54,300	\$53,913
Education (Age 25+)			
2022 Estimated Elementary (Grade Level 0 to 8)	1.1%	1.7%	1.8%
2022 Estimated Some High School (Grade Level 9 to 11)	2.2%	2.5%	2.4%
2022 Estimated High School Graduate	11.5%	13.1%	13.3%
2022 Estimated Some College	14.7%	20.2%	20.3%
2022 Estimated Associates Degree Only	6.4%	7.1%	7.1%
2022 Estimated Bachelors Degree Only	37.2%	33.0%	33.1%
2022 Estimated Graduate Degree	27.0%	22.3%	22.1%
Business			
2022 Estimated Total Businesses	2,282	9,448	18,437
2022 Estimated Total Employees	22,944	82,486	150,281
2022 Estimated Employee Population per Business	10.1	8.7	8.2
2022 Estimated Residential Population per Business	4.5	11.1	14.6

©2022, Sites USA, Chandler, Arizona, 480-491-1112 Demographic Source: Applied Geographic Solutions 6/2022, TIGER Geography - RS1

This report was produced using data from private and government sources deemed to be reliable. The information herein is provided without representation or warranty.

For more information, please contact:

JEFF OLSON 503.957.1452 | jeff@cra-nw.com KELLI MAKS 503.680.3765 | kelli@cra-nw.com

KNOWLEDGE

RELATIONSHIPS

EXPERIENCE



♀ 15350 SW Sequoia Parkway, Suite 198 • Portland, Oregon 97224
www.cra-nw.com 
夕 503.274.0211

The information herein has been obtained from sources we deem reliable. We do not, however, guarantee its accuracy. All information should be verified prior to purchase/leasing. View the Real Estate Agency Pamphlet by visiting our website, <u>www.cra-nw.com/home/agency-disclosure.html</u>. CRA PRINTS WITH 30% POST-CONSUMER, RECYCLED-CONTENT MATERIAL.